

AAFA

Exhibit 13

FIGURE 1.2 LOCATION OF MINE APPLICATION AREA FOR THE PROPOSED BROOK MINE SUPERIMPOSED ON QUAD TOPO MAP



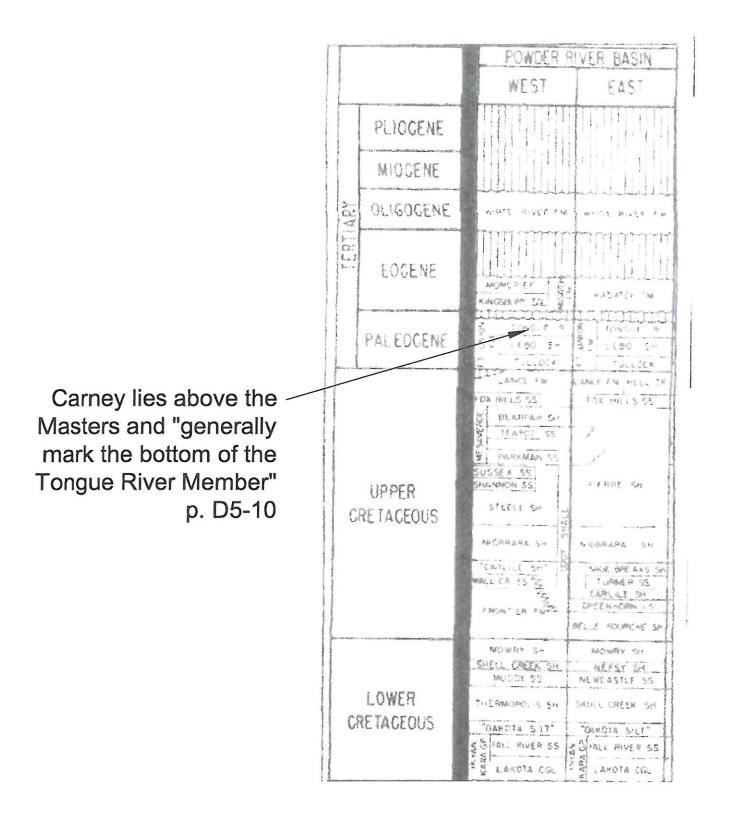


FIGURE 2.1 GEOLOGIC COLUMN FOR PROPOSED MINE SITE (SEE P.D5-F4)

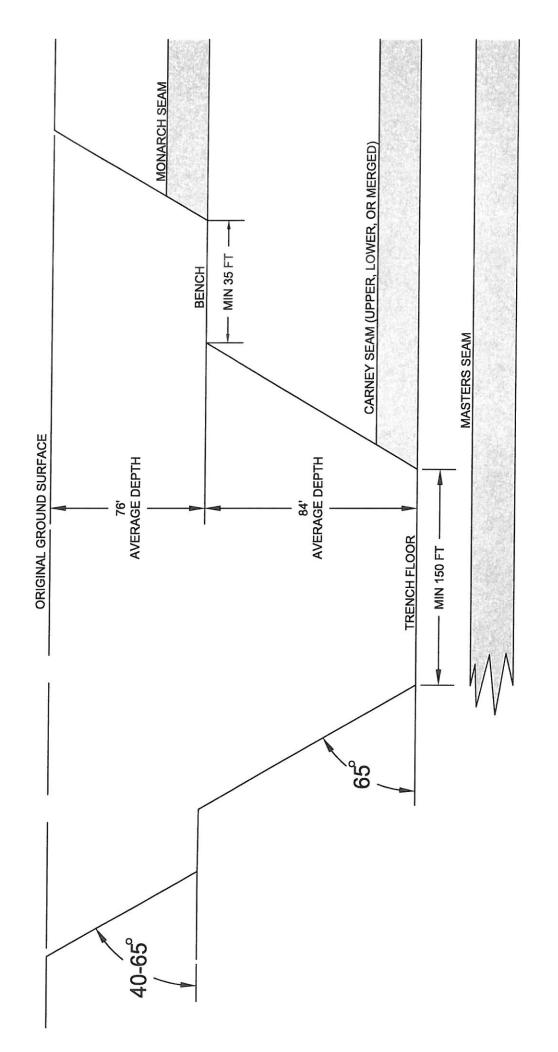
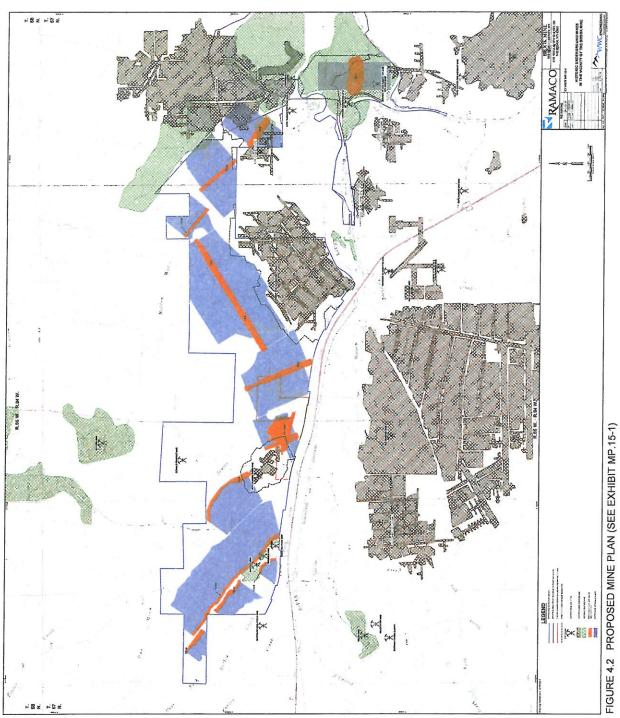
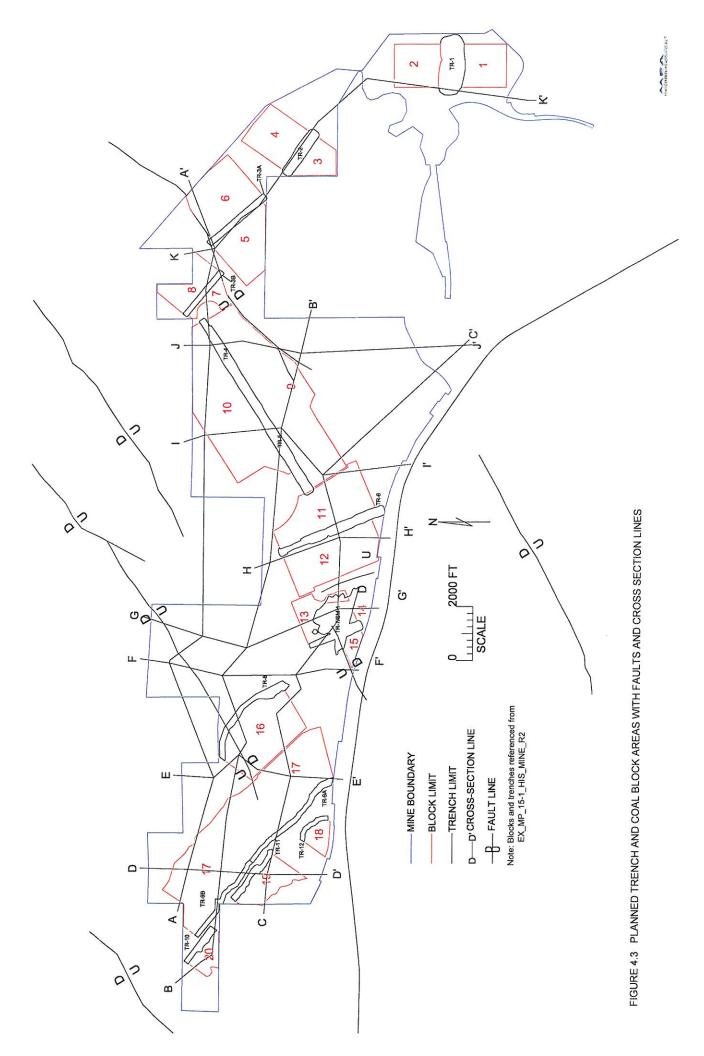


FIGURE 4.1 ILLUSTRATION OF PROPOSED HIGHWALL MINING OF COAL VIA STRIP-MINED TRENCH EXCAVATIONS (SEE P. MP-F2)





NOMENCLATURE FOR GUIDELINES - HIGHWALL MINING

NOT TO SCALE

FIGURE 4.4 PROPOSED HIGHWALL MINING AND PILLAR CONFIGURATION (SEE P. MP-F3)



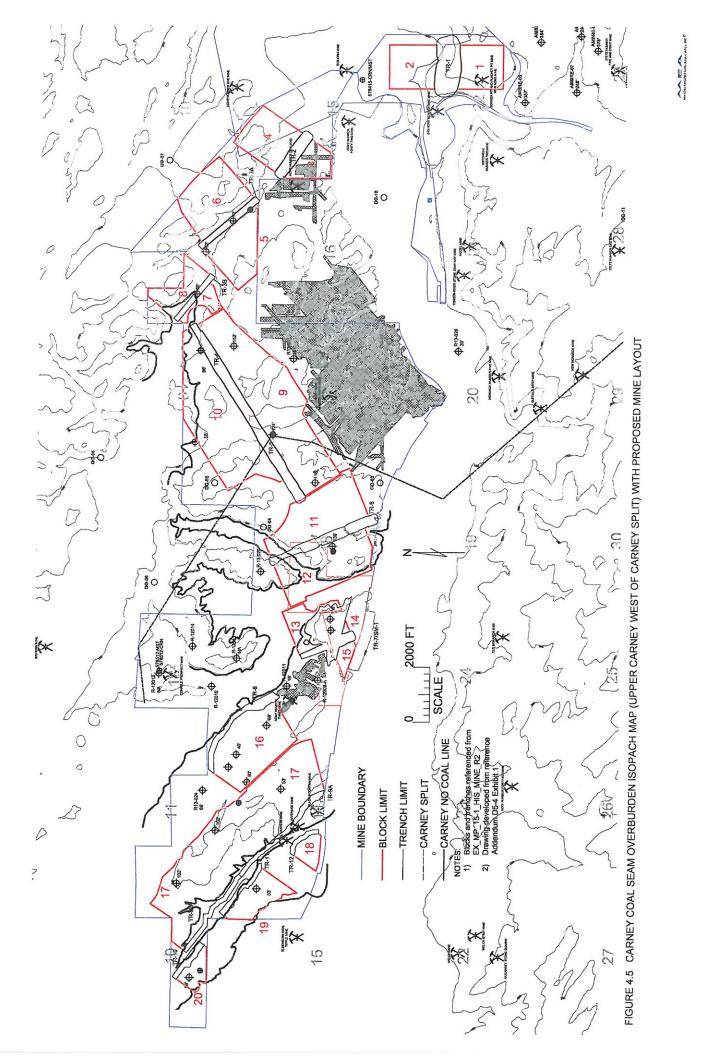


FIGURE 4.6 CARNEY COAL SEAM THICKNESS ISOPACH EAST OF SEAM SPLIT WITH PROPOSED MINE LAYOUT

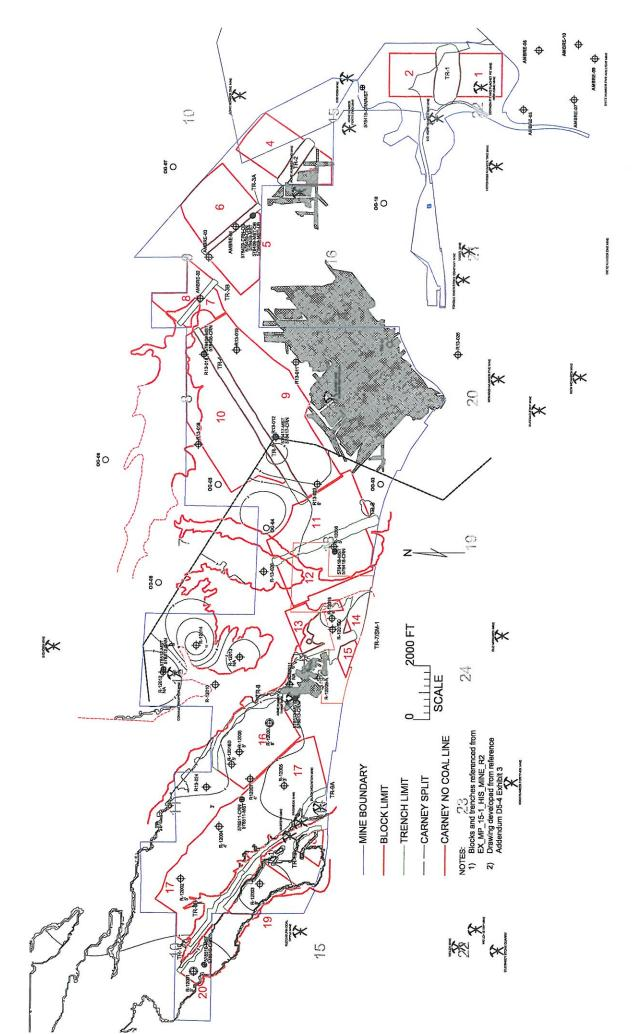


FIGURE 4.7 UPPER CARNEY COAL SEAM THICKNESS ISOPACH MAP WEST OF CARNEY SEAM SPLIT WITH PROPOSED MINE LAYOUT

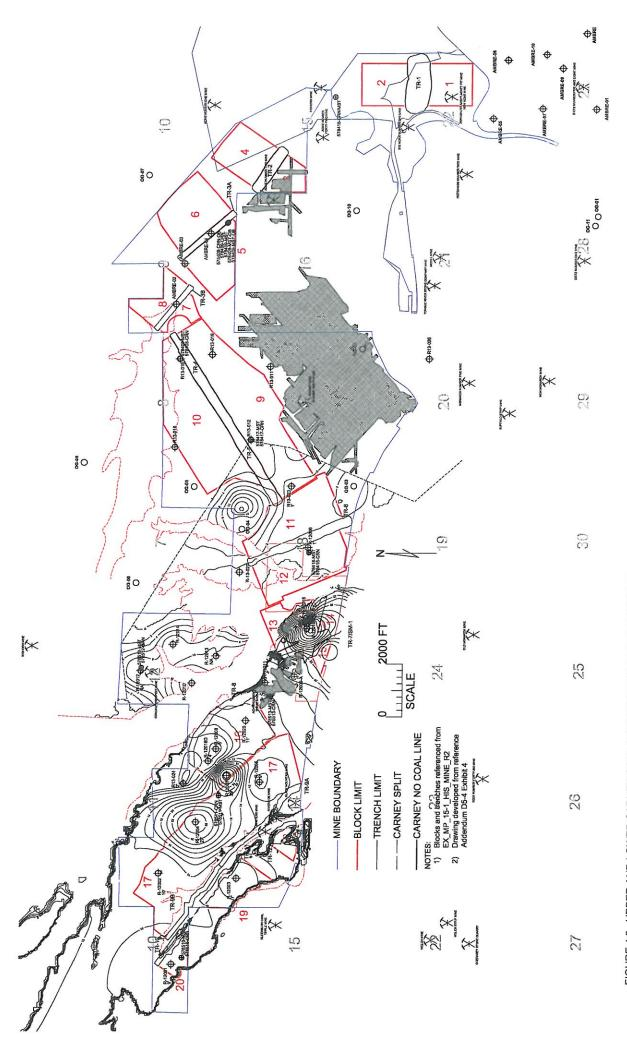


FIGURE 4.8 UPPER AND LOWER CARNEY COAL SEAM INTERBURDEN ISOPACH MAP, WEST OF SEAM SPLIT WITH PROPOSED MINE LAYOUT

FIGURE 4.9 LOWER CARNEY COAL SEAM THICKNESS ISOPACH MAP, WEST OF SEAM SPLIT WITH PROPOSED MINE LAYOUT

FIGURE 4.10 CARNEY AND MASTERS COAL SEAM INTERBURDEN ISOPACH MAP WITH PROPOSED MINE LAYOUT

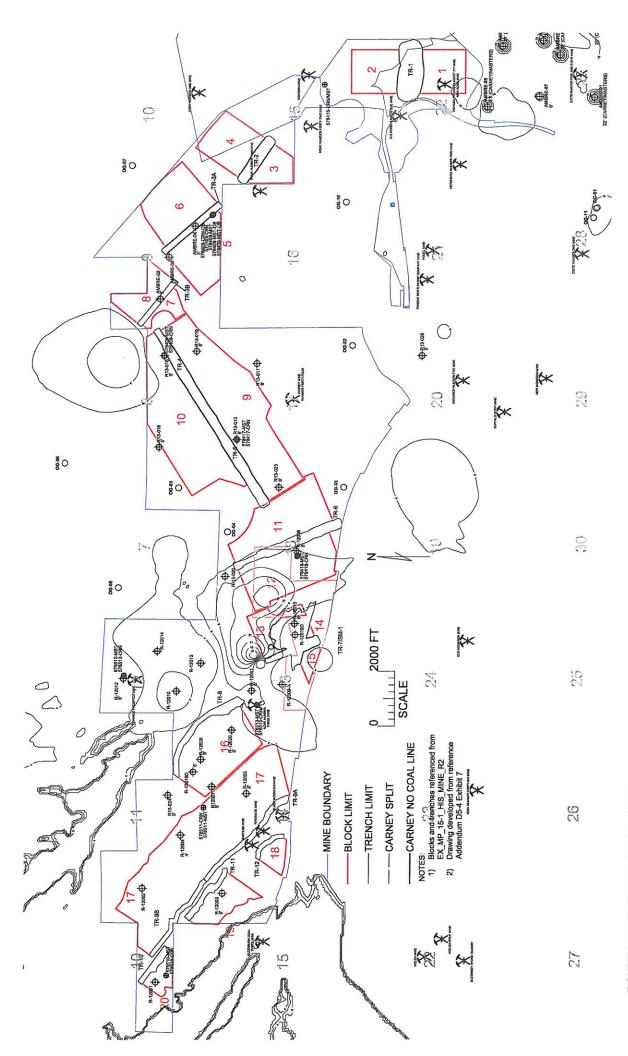


FIGURE 4.11 MASTERS COAL THICKNESS ISOPACH WITH PROPOSED MINE LAYOUT

TO THOMERENGASSOCIATES INC.

FIGURE 4.12 MASTERS COAL BOTTOM ELEVATION ISOPACH WITH PROPOSED MINE LAYOUT

MACON INSPERING ASSOCIATES IN TO

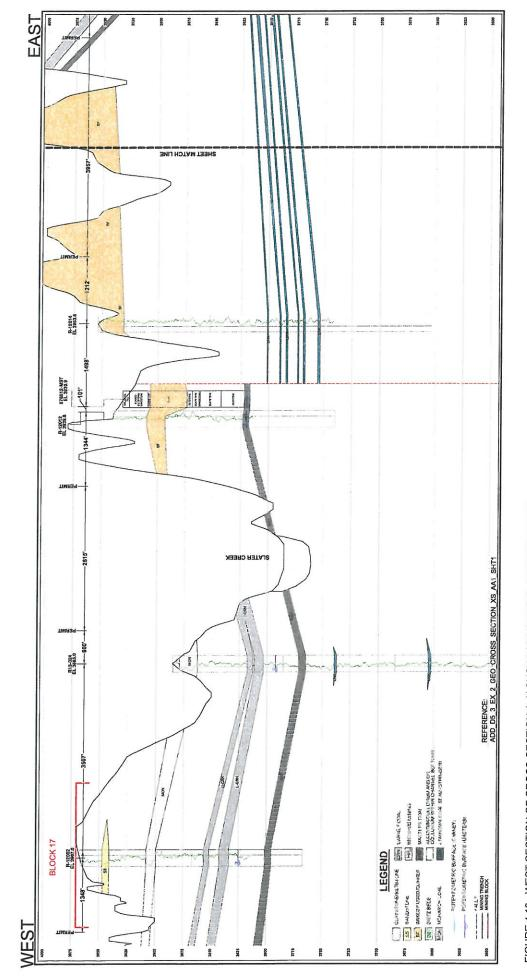


FIGURE 4.13 WEST SECTION OF CROSS-SECTION A.A' SHOWING MINING BLOCK AND TRENCH EXTENTS OF THE PROPOSED BROOK MINE

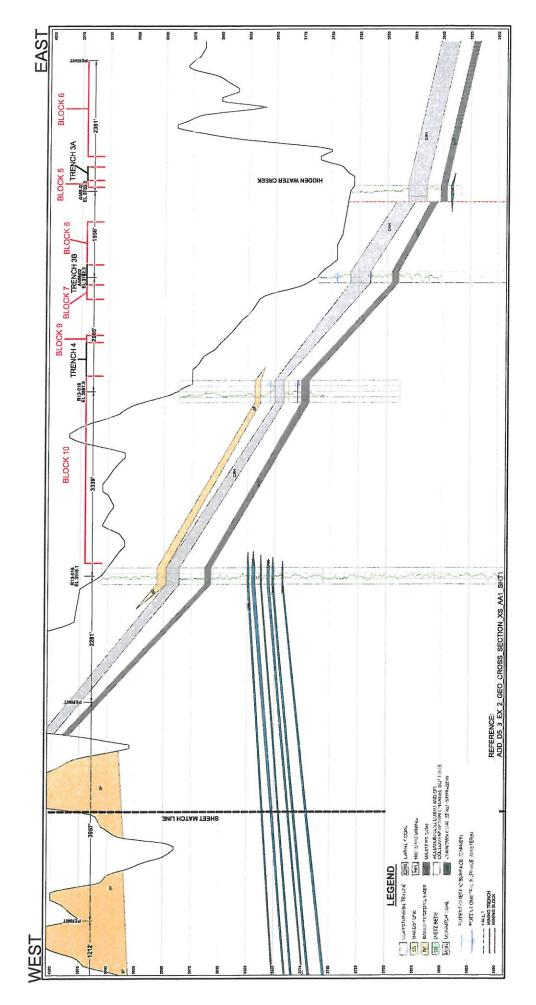


FIGURE 4.14 EAST SECTION OF CROSS-SECTION A-A' SHOWING MINING BLOCK AND TRENCH EXTENTS OF THE PROPOSED RAMACO MINE

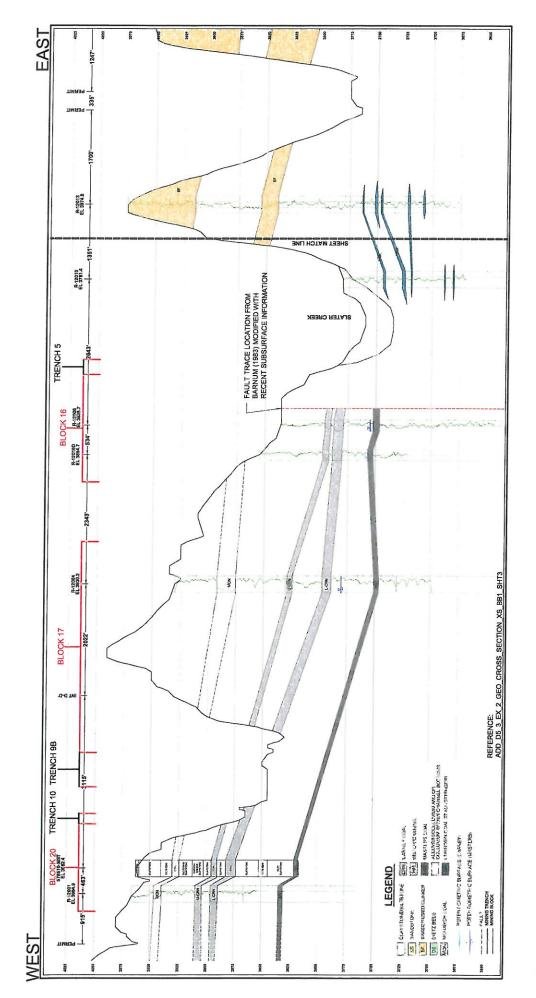


FIGURE 4.15 WEST SECTION OF CROSS-SECTION B-B' SHOWING MINING BLOCK AND TRENCH EXTENTS OF THE PROPOSED BROOK MINE

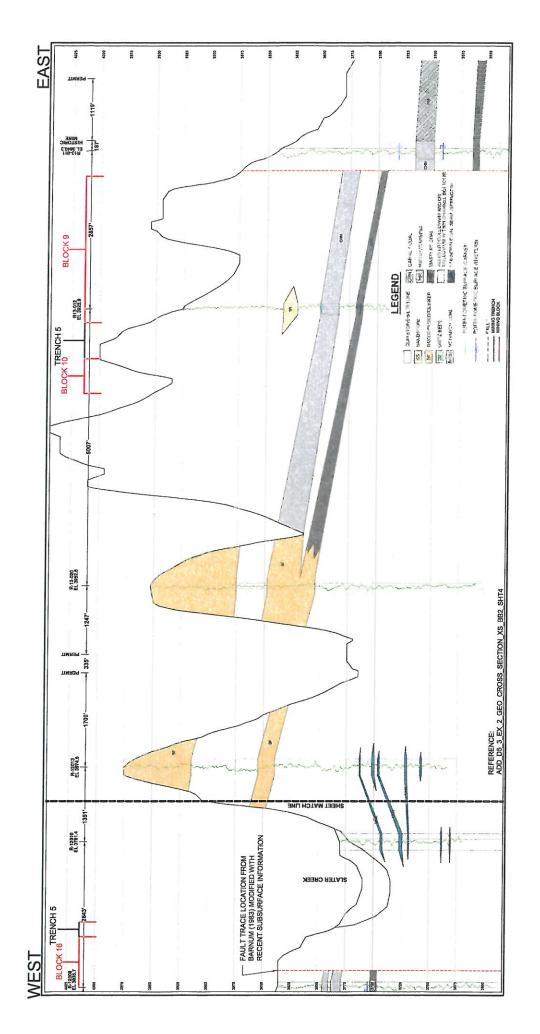


FIGURE 4.16 EAST SECTION OF CROSS-SECTION B-B' SHOWING MINING BLOCK AND TRENCH EXTENTS OF THE PROPOSED BROOK MINE